Tornadoes Analysis Santa Catarina, Southern Brazil, 2022 Season

Ricardo Gobato^{1*}, Abhijit Mitra², and Lauro Figueroa Valverde³

¹Green Land Landscaping and Gardening, Seedling Growth Laboratory Parana, Brazil

²Department of Marine Science, West Bengal, India

³University Autonomous of Campeche (Faculty of Chemical-Biological Sciences), Mexico

Corresponding Author*

Ricardo Gobato

Green Land Landscaping and Gardening

Seedling Growth Laboratory,

Parana, Brazil

E-mail: ricardogobato@hotmail.com

Copyright: © 2022 Gobato, R. This is an open-access article distributed under the terms of the Creative Commons Attribution License, which permits unrestricted use, distribution, and reproduction in any medium, provided the original author and source are credited.

Received: 01-Oct-2022, Manuscript No. JCWF-22-20041; Editor assigned: 15- Oct -2022, Pre QC No. JCWF-22-20041(PQ); Reviewed: 15- Oct -2022, QC No. JCWF-22-20041(Q); Revised: 17-Oct -2022, Manuscript No. JCWF-22-20041(R); Published: 25-Oct-2022, DOI:10.35248/2332-2594.22.10 (10).372

Abstract

Large storms such as tornadoes and extratropical cyclones have become increasingly common in southern Brazil. The season of strong storms has been increasingly evident between autumn and winter in southern Brazil, such as hurricane Catarina. Several tornadoes were evidenced in 2022 in this region, and the ones discussed here are from Its and Concodia, which crossed the rural areas of Santa Catarina, causing great damage to their avian production. As the main focus, the one of Concordia was analyzed, classified as category F1, and approximate dimensions of 100 m in diameter.

Keywords: Tornadoes • Storms • Santa catarina • Southern Brazil • Damage

Introduction

Tornado is a violently rotating column of air that is in contact with both the surface of the earth and a cumulonimbus cloud or, in rare cases, the base of a cumulus cloud. They are often referred to as twisters or cyclones, [1-3] although the word cyclone is used in meteorology, in a wider sense, to name any closed low-pressure circulation. The occurrence of tornadoes has become increasingly common in the southern region of Brazil. Several tornadoes have formed and evidenced in 2022 in the states of Parana, Santa Catarina and Rio Grande do Sul, the southern region of Brazil [4,5].

Tornadoes come in many shapes and sizes, but they are typically in the form of a visible condensation funnel, whose narrow end touches the earth and is often encircled by a cloud of debris and dust in Figures 1-5. Most tornadoes have wind speeds less than 110 miles per hour (180 km/h), are about 250 feet (80 m) across, and travel a few miles (several kilometers) before dissipating. The most extreme tornadoes can attain wind speeds of more than 300 miles per hour (480 km/h), stretch more than two miles (3 km) across, and stay on the ground for dozens of miles (more than 100 km) [6,7].

Various types of tornadoes include the landspout, multiple vortex tornado, and waterspout. Waterspouts are characterized by a spiraling funnel-shaped wind current, connecting to a large cumulus or cumulonimbus cloud. They are generally classified as non-supercellular tornadoes that develop over bodies of water, but there is disagreement over whether to classify them as true tornadoes. These spiraling columns of air frequently develop in tropical areas close to the equator, and are less common at high latitudes. Other tornado-like phenomena that exist in nature include the gustnado, dust devil, fire whirls, and steam devil; downbursts are frequently confused with tornadoes, though their action is dissimilar [8].

News

Corcordia

The Civil Defense of Santa Catarina confirmed on Tuesday morning (28) the passage of a tornado in Concórdia, in the West, on Wednesday night (22). Wind gusts in the city reached 108km/h. According to the technical note of the agency, the tornado recorded in the municipality was of "low intensity and associated with a severe storm". At least 50 homes and rural properties were affected and the estimated damage so far has reached R\$ 10 million. There were no injuries. [9]

ITA

Wednesday's storm also wreaked havoc in other cities. There were records of landslides and flooding points in Chapecó, Cordilheira Alta, and Campos Novos. In Aurora, in the Itajaí Valley, a flood blocked a section of the SC-350. According to the NSC Meteorological Center, a tornado is a weather phenomenon that occurs with the arrival of cold fronts when air moves quickly around a center of low pressure [10]

The Civil Defense of Santa Catarina confirmed the passage of a tornado in the city of It'a on the afternoon of Thursday. the 13th. The official report was published in the early afternoon of this Friday, the 14th. According to information already disclosed, the storm caused damage to public and private improvements, vegetation fall on buildings and public roads, in addition to electricity and communication cables being hit. A damage assessment is still being completed [11,12] (Figure 1).

According to Civil Defense meteorologists, the phenomenon occurred between 4:20 pm and 4:40 pm, and concluded that the instability supercell that passed through the municipality gave rise to a tornado, with an estimated speed of around 110 km/h-120 km/h [13-15].

The last record of a tornado in the region was in June of that year, when part of the interior of Conc'odia suffered damage due to strong winds, which occurred in the region of BR 153 to the communities of Barra Bonita and Tiradentes (Figures 2-5).

Analysis

Large storms such as tornadoes and extratropical cyclones have become increasingly common in southern Brazil. The season of strong storms has been increasingly evident between autumn and winter in southern Brazil such as hurricane Catarina [16].

Figures 6 and 7 shows the sea level pressure chart image, formulated by the Brazilian Navy, for June 21, 2022, 0012Z. It stands out for the analysis of the causes of the formation of the tornado, two zones of high pressure, one to the south of the Pacific Ocean, the other covering the whole of Paraguay, and the north of Argentina. And a low-pressure zone



Figure 1. Photo of the damage caused in rural areas where the tornado passed, municipality of Concórdia Santa Catarina [12].



Figure 2. Photo of the damage caused in rural areas where the tornado passed, municipality of Concórdia, Santa Catarina [14].



Figure 3. Photo of the damage caused in rural areas where the tornado passed, municipality of Concórdia, Santa Catarina.



Figure 4. Photo of the damage caused in rural areas where the tornado passed, municipality of Concórdia, Santa Catarina. [14].



Figure 5. Photo of the damage caused in rural areas where the tornado passed, municipality of Concórdia, Santa Catarina [14].

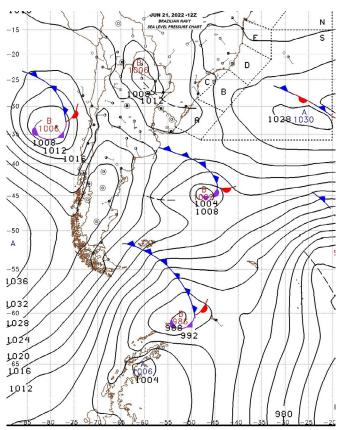


Figure 6. The figure shows the sea level pressure chart image, formulated by the Brazilian Navy, for June 21, 2022, 0012Z. It stands out for the analysis of the causes of the formation of the tornado, two zones of high pressure, one to the south of the Pacific Ocean, the other covering the whole of Paraguay, and the north of Argentina. And a low-pressure zone south of the Atlantic Ocean. All causing a mass displacement of cold air [16].

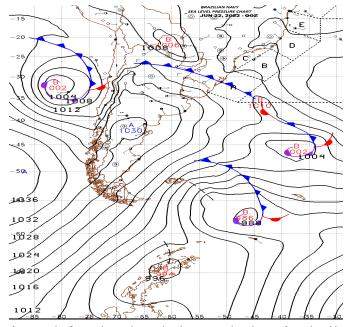


Figure 7. The figure shows the sea level pressure chart image, formulated by the Brazilian Navy, for June 22, 2022, 00Z. It stands out for the analysis of the causes of the formation of the tornado, two zones of high pressure, one to the south of the Pacific Ocean, the other covering the whole of Paraguay, and the north of Argentina. And a low pressure zone south of the Atlantic Ocean. All causing a mass displacement of cold air.[16]

south of the Atlantic Ocean. All causing a mass displacement of cold air.

The tornado observed by the Civil Defense of the State of Santa Catarina, was formed due to the shock of a large mass of hot air that were stationed over the Center-West, Southeast, and Parana state regions, which blocked the advance of the cold front coming from Argentina, from

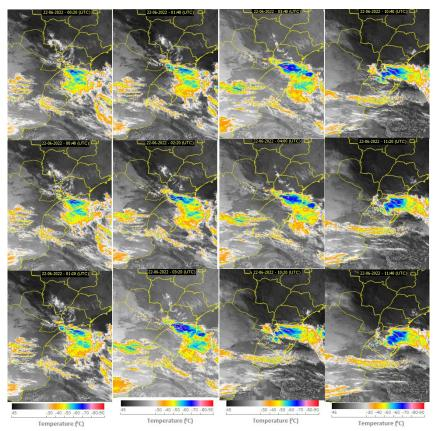


Figure 8. The figure shows 12 satellite images highlighted as a function of the temperature of clouds near the surface, for the time (UTC) from 00:20 to 11:40 on June 22, 2022 [17].

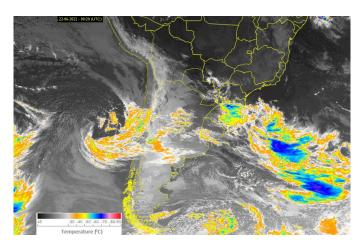


Figure 9. The figure shows satellite images highlighted as a function of the temperature of clouds near the surface, for the time from 00:20 (UTC) on June 22, 2022 [17].

which it was forced to move to the west of the southern region of Brazil, forming in the west and between the states of Rio Grande do Sul and Santa Catarina[17].

Analyzing the enhanced satellite images obtained from the REDEMET website for the cloud temperature of June 22, 2022, time (UTC) 00:00 to 11:40, it appears that the tornado probably formed between 2 am and 4 am on the 22nd, with greater intensity at 03:20 [8] (Figure 8). According to the damage caused to rural properties in the municipality of Chapecó, it can be classified as category F1 with approximate dimensions of 100 m in diameter (Figures 1-5).

A low-pressure area of 1002 mb formed in the Pacific Ocean, west of the Chilean coast, between the 25th and 40th parallels, generating winds that gave rise to a cold front that moved into the southern region of Chile and Argentina, (Figures 6 and 7). Pulled by a 1030 mb high-pressure zone formed in southern Argentina, between parallels 40 and 45 South, added to the extratropical cyclone of 986 mb of pressure in the South Atlantic, between parallels 55 and 60 South, created conditions for the formation of this strong cold front, which advanced through Argentina, Uruguay, Rio

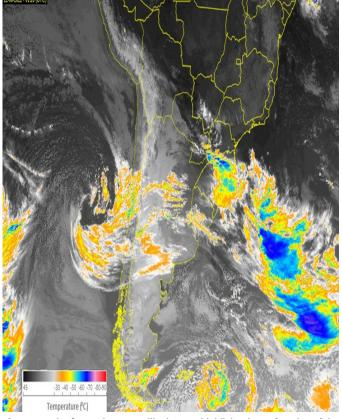


Figure 10. The figure shows satellite images highlighted as a function of the temperature of clouds near the surface, for the time from 01:20 (UTC) on June 22, 2022 [17].

Grande do Sul, Santa Catarina. After the passage of this strong storm through these areas, it dispersed on the east coast of southern Brazil, entering the Atlantic Ocean, (Figures 9-12).

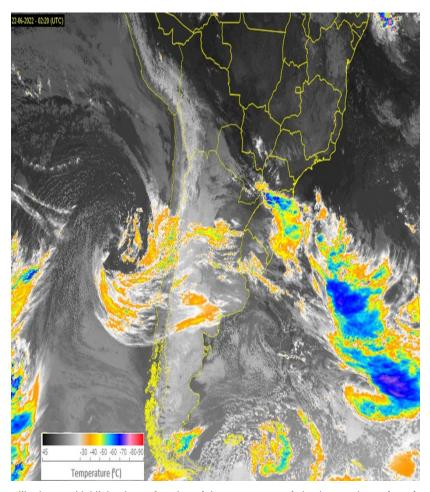


Figure 11. The figure shows satellite images highlighted as a function of the temperature of clouds near the surface, for the time from 02:20 (UTC) on June 22, 2022 [17].

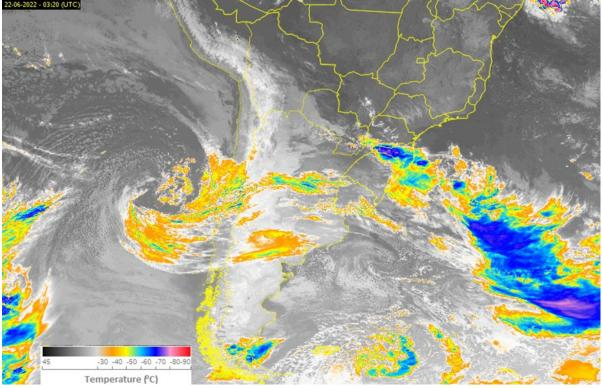


Figure 12. The figure shows satellite images highlighted as a function of the temperature of clouds near the surface, for the time from 03:20 (UTC) on June 22, 2022 [17].

Conclusion

Large storms such as tornadoes and extratropical cyclones have become increasingly common in southern Brazil. The season of strong

storms has been increasingly evident between autumn and winter in southern Brazil, such as hurricane Catarina. With a low-pressure area of 1002 mb formed in the Pacific Ocean, west of the Chilean coast, between the 25th and 40th parallels, generated winds that gave rise to a cold front that moved into the southern region of Chile and Argentina. Pulled by a 1030 mb high-pressure zone formed in southern Argentina, between parallels 40 and 45 South, added to the extratropical cyclone of 986 mb of pressure in the South Atlantic, between parallels 55 and 60 South, created conditions for the formation of this strong cold front, which advanced through Argentina, Uruguay, Rio Grande do Sul, Santa Catarina. After the passage of this strong storm through these areas, it dispersed on the east coast of southern Brazil, entering the Atlantic Ocean.

Several tornadoes have formed and evidenced in 2022 in the states of Parana, Santa Catarina and Rio Grande do Sul, a southern region of Brazil. The Concordia tornado, which crossed the rural area of Santa Catarina, caused great damage to its avian production. Classified here as category F1, and approximate dimensions of 100 m in diameter.

References

- Gobato, R., et al. "Tornadoes Analysis Concordia, Santa Catarina, Southern Brazil, 2022 Season."
- Gobato, R, et al. "Storm Vortex in the Center of ParanÃ; State on June 6, 2017: A Case Study." Sumerianz J Sci Res 2.2 (2019): 24-31.
- 3. Gobato, R, et al. "Vortex cotes's spiral in an extratropical cyclone in the southern coast of brazil." Arch Biome Eng Biotech 4.5 (2020): 1-4.
- Heidari. A., et al. "Cyclone bomb hits southern brazil in 2020." J Atmos Sci Res 3.3 (2020).
- Risso Gobato, and Heidari A., "Evidence of tornadoes reaching the countries of rio branco do ivai and rosario de ivai, southern brazil on june 6, 2017." Climatol Weather Forecast 6.4 (2018).
- 6. Gobato R, and Heidari A., "Evidence of tornadoes reaching the countries

- of rio branco do ivai and rosario de ivai, southern brazil on june 6, 2017." Climatol Weather Forecast 6.4 (2018).
- Gobato, R., Mitra Abhijit., "Tornadoes Analysis Concordia, Santa Catarina, Southern Brazil, 2022 Season.".
- Mitra, A and Figueroa L. "Tornadoes Analysis Concordia, Santa Catarina, Southern Brazil, 2022 Season.".
- Bluestein., Howard B. "Severe convective storms and tornadoes." Springer 10 (2013): 978-3.
- Alireza H., et al. "Cotes's Spiral Vortex in Extratropical Cyclone Bomb South Atlantic Oceans." Aswan Uni J Env Stud 1.2 (2020): 147-156.
- Mitra A., and Lauro F V. "Tornadoes Analysis Concordia, Santa Catarina, Southern Brazil, 2022 Season.".
- "Avisos meteorológicos," Defesa Civil do Estado de Santa Catarina, Jun, 2022.
- "Gobato, R., Mitra A., and Lauro Figueroa Valverde. "Tornadoes Analysis Concordia, Santa Catarina, Southern Brazil, 2022 Season."
- Campos, Ricardo M., et al. "Extreme wind and wave predictability from operational forecasts at the Drake passage." J Offshore Mechanics Arctic Eng. 143.2 (2021).
- 15. Gobato, R., et al. "Spiral Galaxies and Powerful Extratropical Cyclone in the Falklands Islands." (2022).
- Gobato, R., et al. V. "Tornadoes Analysis Concordia, Santa Catarina, Southern Brazil, 2022 Season.
- Gobato, R., Alekssander Gobato., and Desire Francine G F. "Study of tornadoes that have reached the state of Parana." *Parana J. Sci. Educ* 2.1 (2016): 1-27.